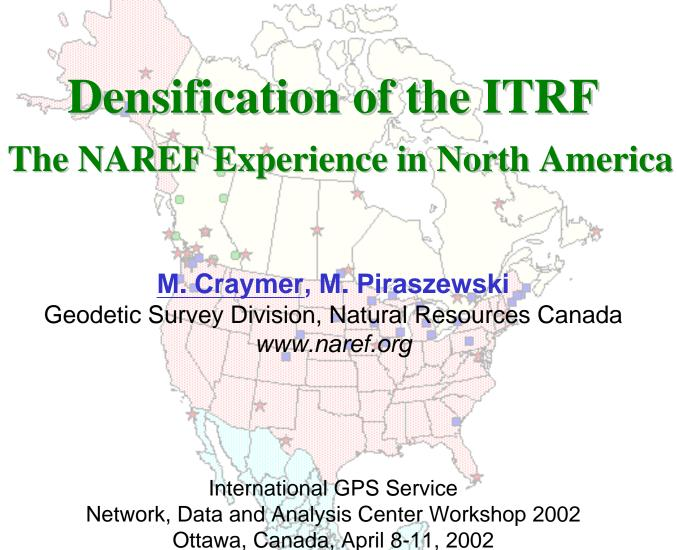
IAG Commission X – N.A. Subcommission NAREF Technical Working Group



Revised May 7, 2002

Outline

- NAREF objectives
- Regional solutions & standards
- Combination of regional solutions
- Integration into IGS global network

NAREF Objectives

Densify the ITRF reference frame in NA

- Densify IGS global network
- Combine various regional and local networks

Generate coordinate solutions

- Weekly combinations of regional solutions
- Cumulative solutions with velocity estimates

Make available to public

- Scientific applications (crustal motion studies)
- Reference stations for integrating surveys into ITRF

Standards for Regional Solutions

State-of-the-art GPS software

- Advanced modelling techniques
- Availability of full covariance matrix
- E.g., Bernese, GAMIT, GIPSY-OASIS, MicroCosm

Fixed IGS orbits & ERPs Ties to IGS global network

- At least 3 IGS global stations
- Preferably all in vicinity of network

Problems

Regional solutions from independent organizations

- Limited resources
- Objectives different from NAREF
- Difficult to impose standards
- Take what we can get

Uneven coverage & redundancy

- Some stations in all solutions
- Many stations in only one solution
- Causes uneven weighting of stations

Standards for Regional Stations

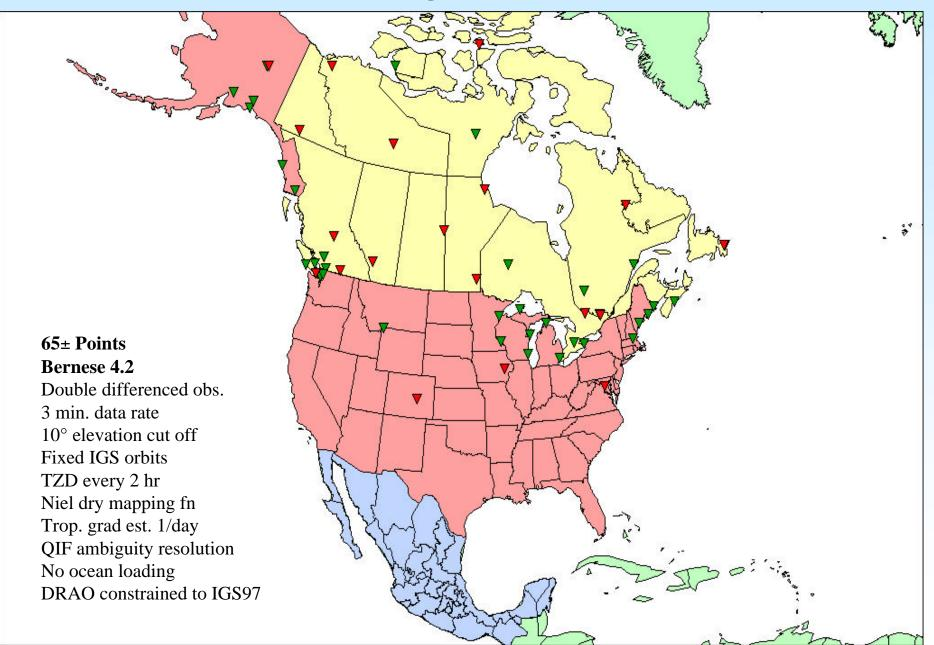
Station selection criteria

- Dual frequency data, 24 hr/day, min. 5 days/week
- Elevation mask angle 10°
- Stable geodetic-quality monumentation (or classify?)
- Complete & up to date station logs
- Overlapping networks/solutions desired
 - Stations in multiple solutions
 - More reliable outlier detection
 - Quantify software "noise" (average out?)

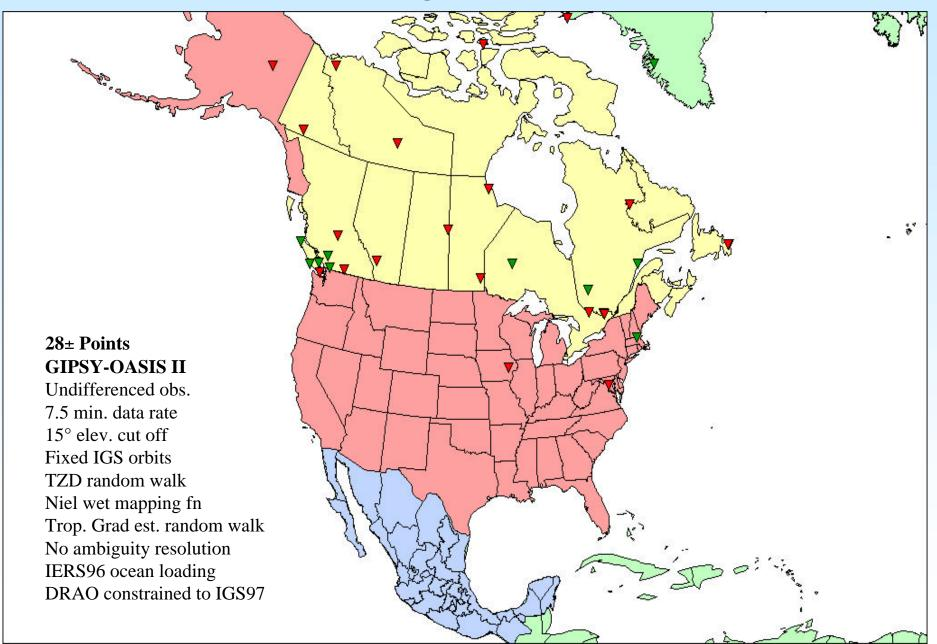
Contributors

Currently 4 solutions
Geodetic Survey Division Bernese Regional Network
Geodetic Survey Division GIPSY Regional Network
Pacific Geoscience Centre WCDA
SIO Plate Boundary Observatory
Need more for US & Mexico
CORS network – over 200 pts (NGS ??)
Mexican permanent GPS network – about 10 pts

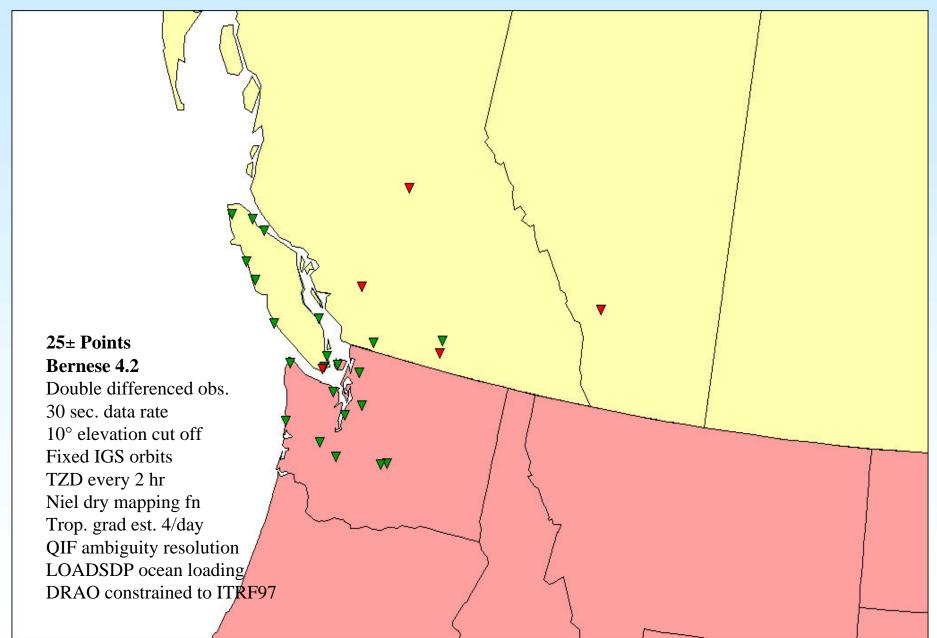
GSD Bernese Regional Network (GSB)



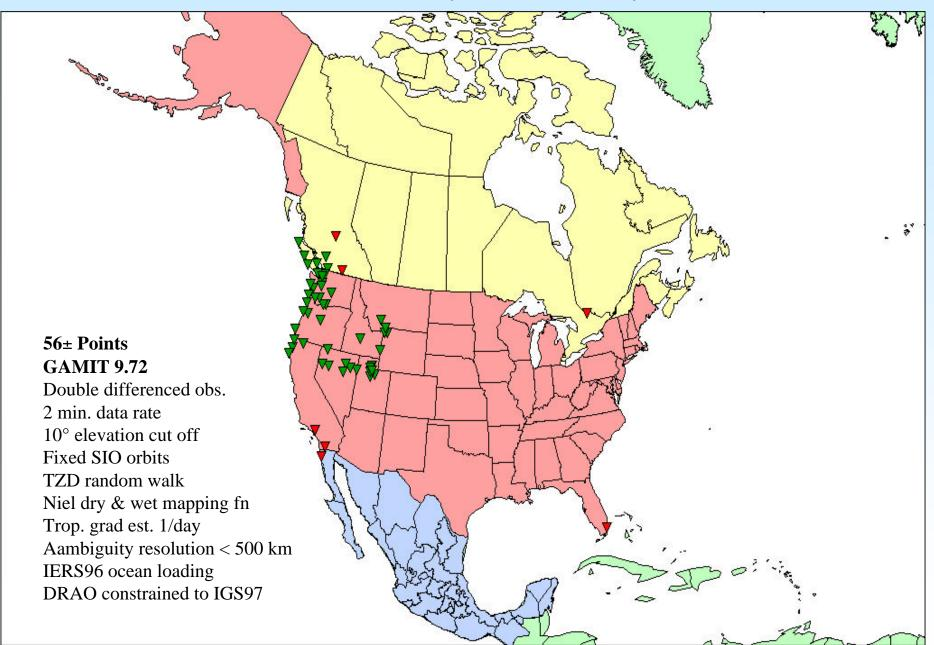
GSD GIPSY Regional Network (GSG)



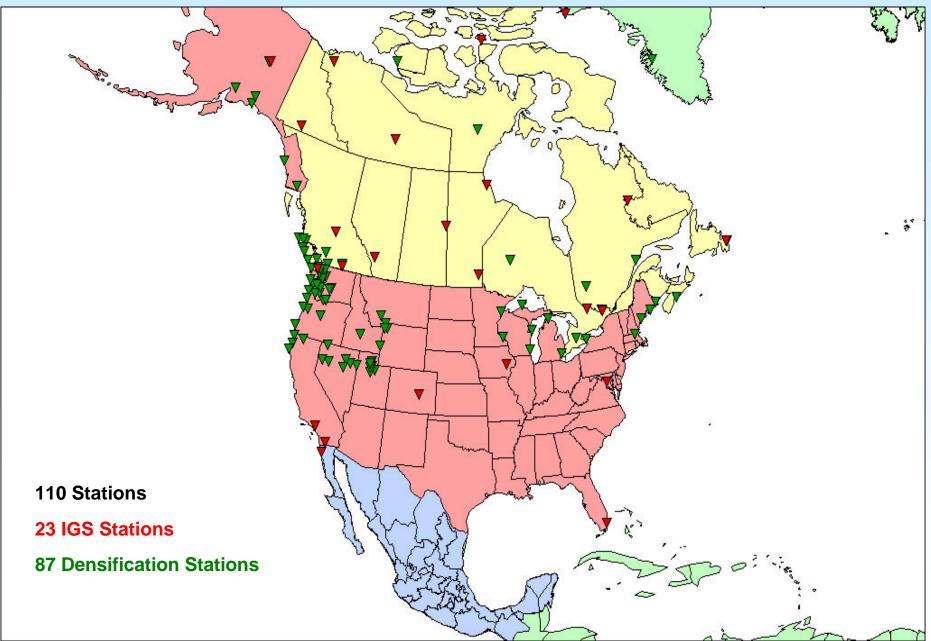
PGC Western Canada Deformation Array (PGC)



SIO Plate Boundary Observatory (PBO)



NAREF Densification Network



Combination of Regional Solutions

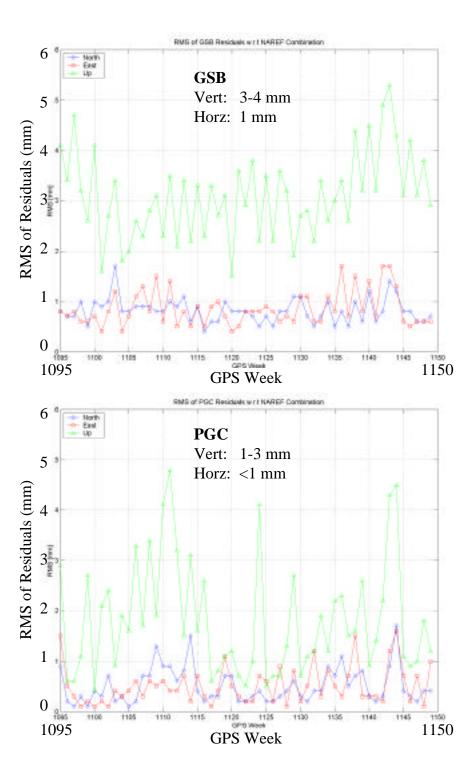
Alignment of Each Regional Solutions

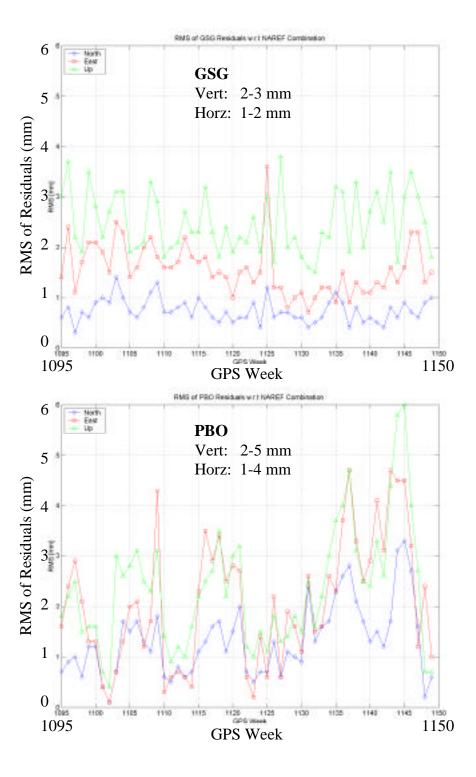
- 1. A priori datum constraints removed
- 2. Aligned to IGS weekly solution (3 translations, 3 rotations, scale change)
- 3. Covariance matrix scaled by WRMS of residuals
- 4. Residuals tested for outliers (outliers removed -> iterate #2-4)

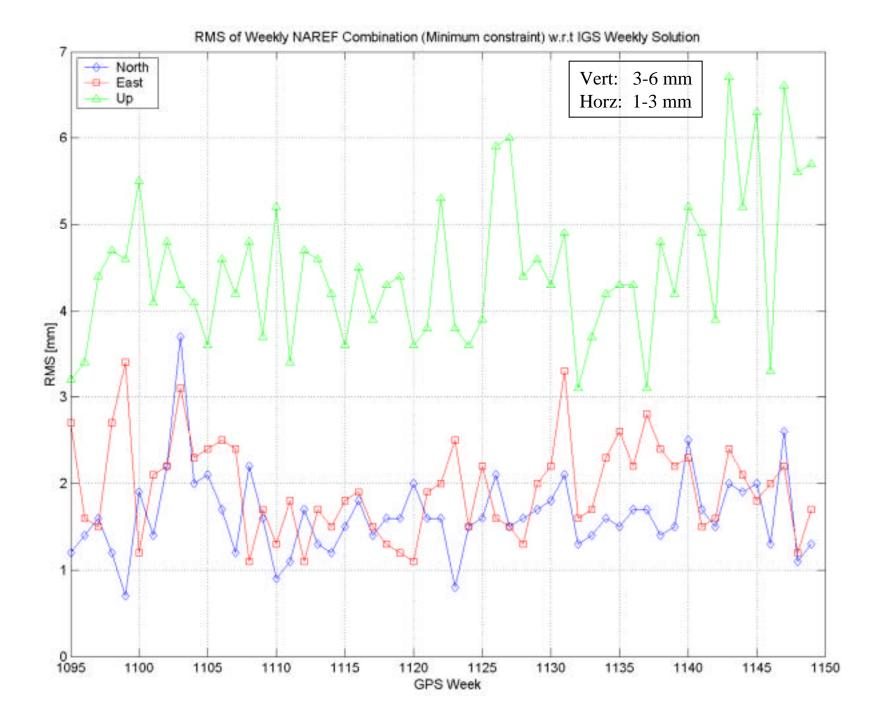
Combination of Regional Solutions

- 5. Summation of normals of (scaled) regional solutions
- 6. Aligned to IGS weekly solution (3 translations., 3 rotations, scale change)
- 7. Covariance matrix scaled by WRMS of residuals
- 8. Residuals tested for outliers (outliers removed -> iterate #2-8)
- 9. Minimum constraint: One IGS reference frame station (DRAO) constrained to IGS97

Software: SINEX Software v1.0 by Remi Ferland (used for IGS)







Integration into Global Network (1)

Fixed constraints (or tightly weighted)

- IGS station coordinates don't change
- But distorts regional covariance matrix in both absolute and relative sense

Weighted constraints

- Equivalent to rigorous sequential adjustment of global & regional
- Summation of normals
- IGS station coordinates change

Integration into Global Network (2)

Transformation

- Align regional solution with global
- Usually done with an inner constraint solution
- IGS station coordinates change

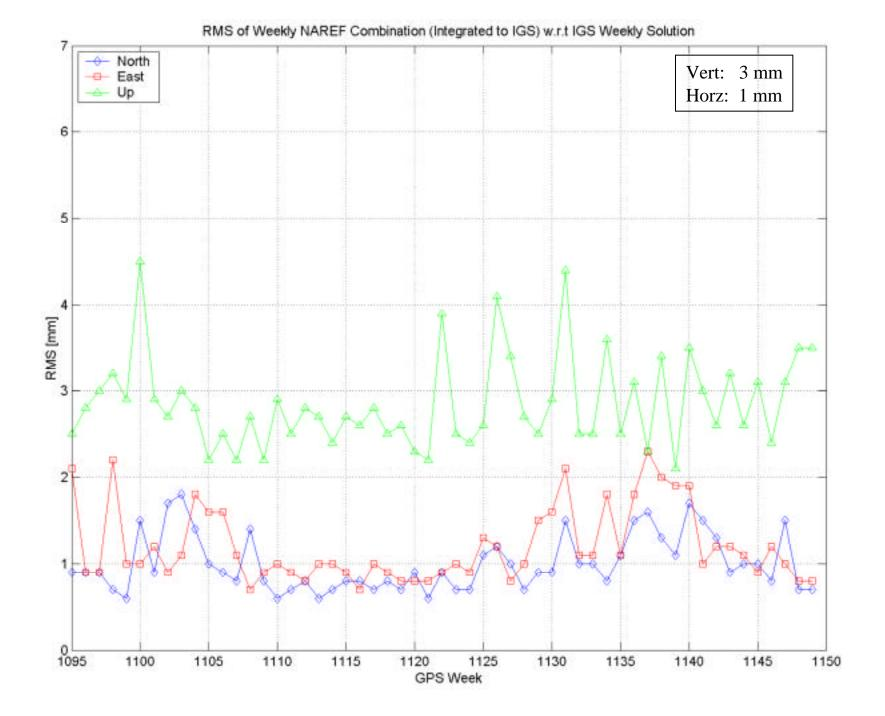
Blaha approach

- Similar to weighted station method
- Additional condition that IGS coordinates don't change
- Difficult (impossible?) to specify constraint in SINEX APRIORI blocks can't remove?

Integration into IGS Global Network

NAREF Approach

- Transformation + weighted constraints
- Transformation/alignment to IGS global network (already done priori to min constraint)
- Remove minimum constraint
- Apply weighted constraints (IGS weekly solution + covariance matrix of common stations)
- Constraints specified in "APRIORI" blocks of SINEX file can be removed



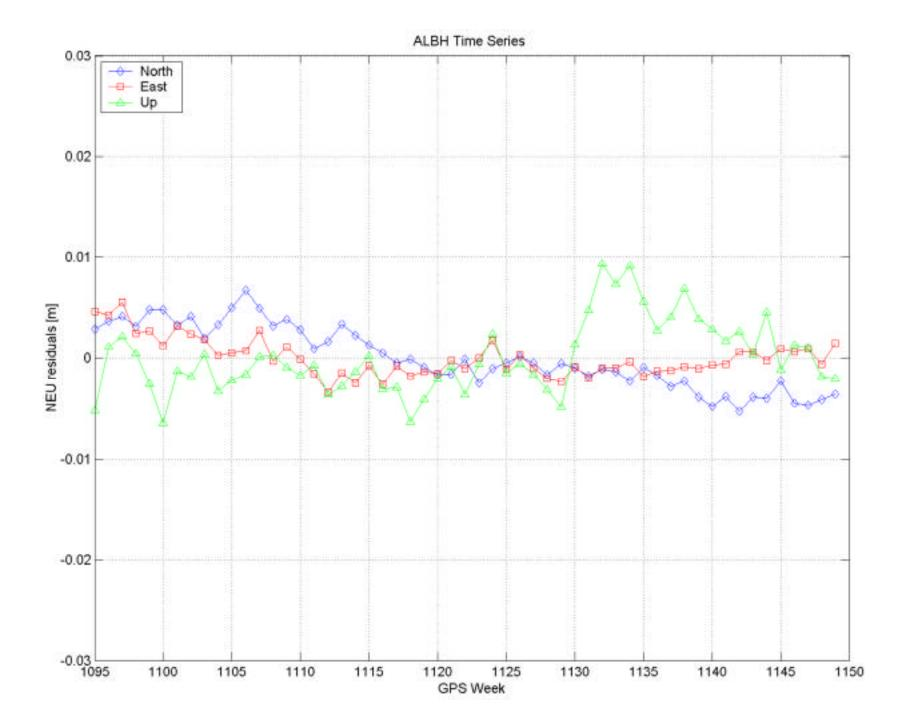
Coordinate Time Series

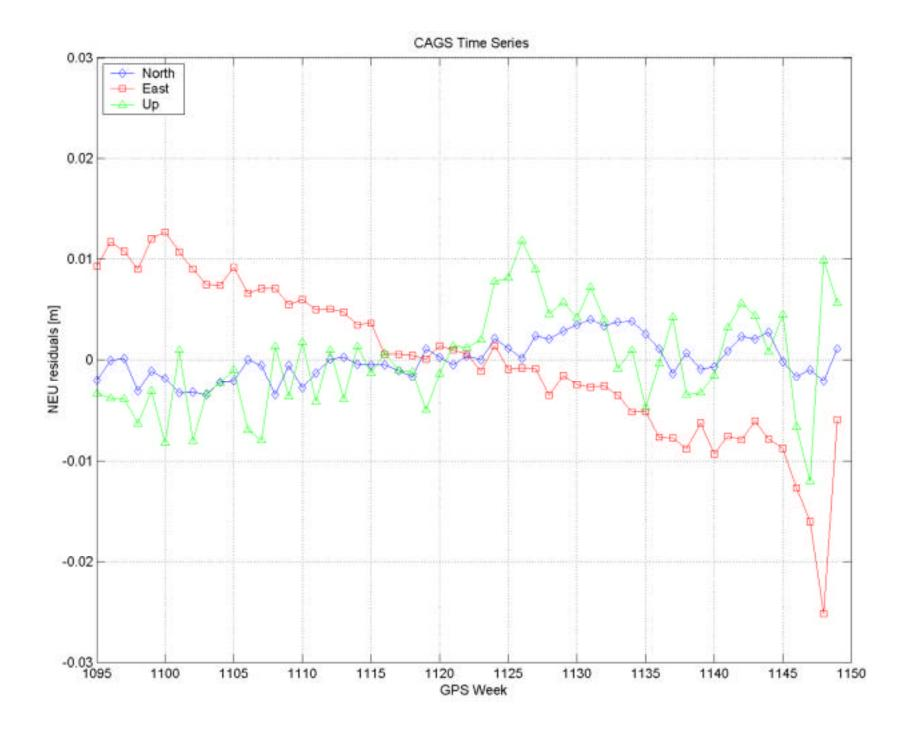
Coordinate Time Series

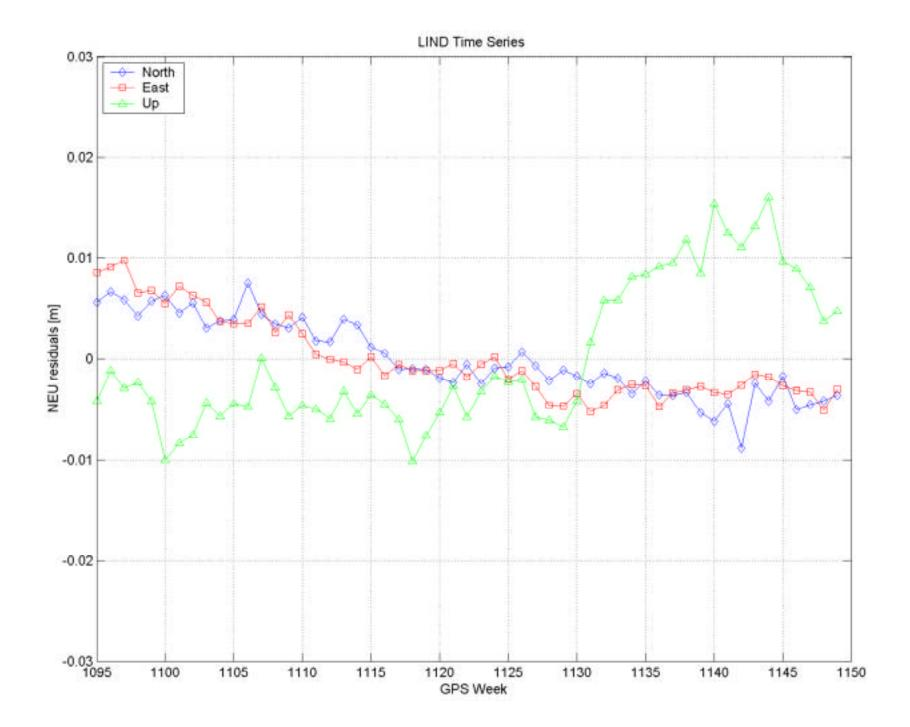
- From weekly NAREF combinations
- Integrated into IGS global network
- For GPS weeks 1095 to 1150 (56 weeks)

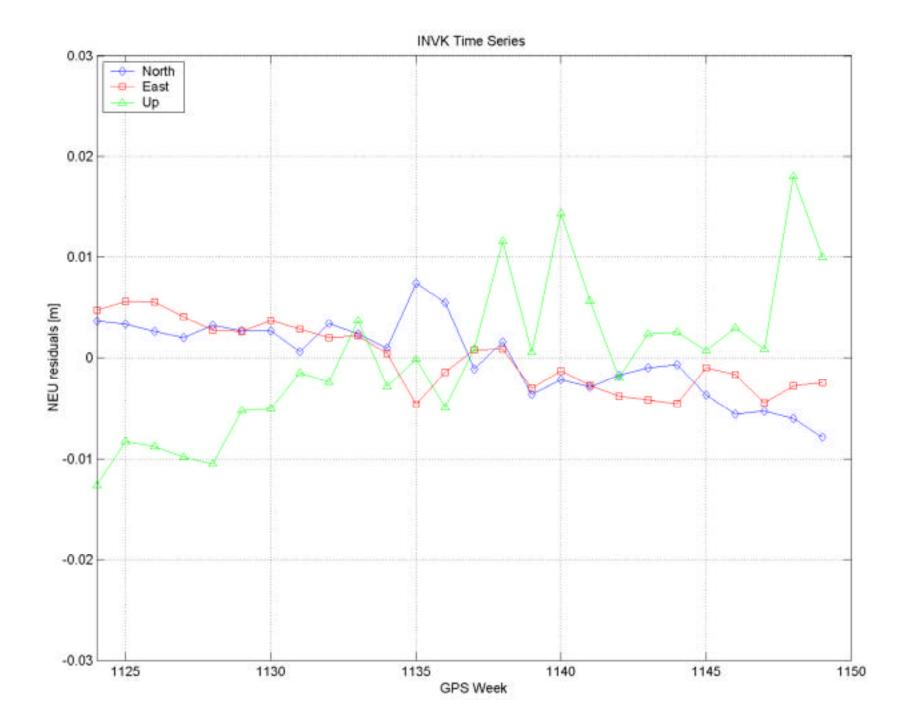
Time Series Plots

- For selected densification points
- Show typical variations in weekly solutions
- In terms of NEU (north, east, up) components
- Coordinate "residuals" are with respect to mean









Future Work

Incorporate other regional networks/solutions

- OSU/NGS Great Lakes CORS network (21 Stations) in progress
- GPS at Arctic Tide Gauges (4 stations) Summer 2002
- CORS network (would cover entire US) ??
- Mexican GPS network (about 10 stations) ??

Submissions to CDDIS to begin next week

• Weekly solutions since beginning of 2001

Regular cumulative solutions with velocities